Automated "Dial Before You Dig" (www.bc1c.ca)


Herman Louie, City of Burnaby GIS Analyst, FME Certified Professional



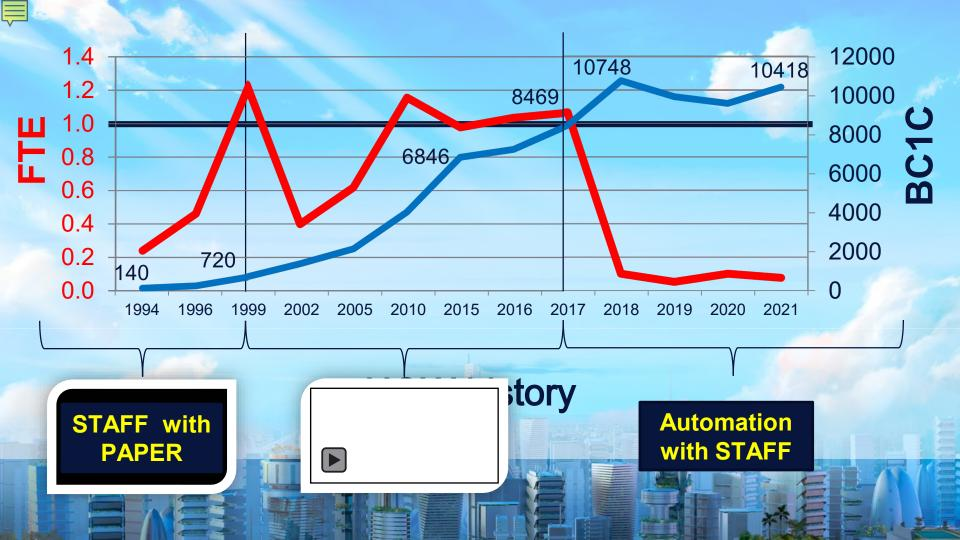
www.burnaby.ca

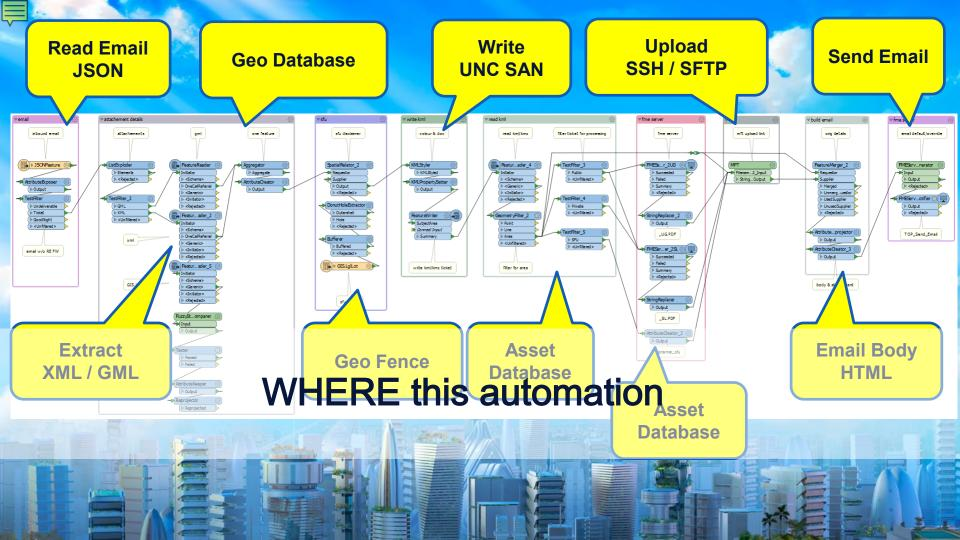
- Population 260,000 (2022)
- 98.6 sq km (38.1 sq mi)
- 16 GIS staff over 3 departments





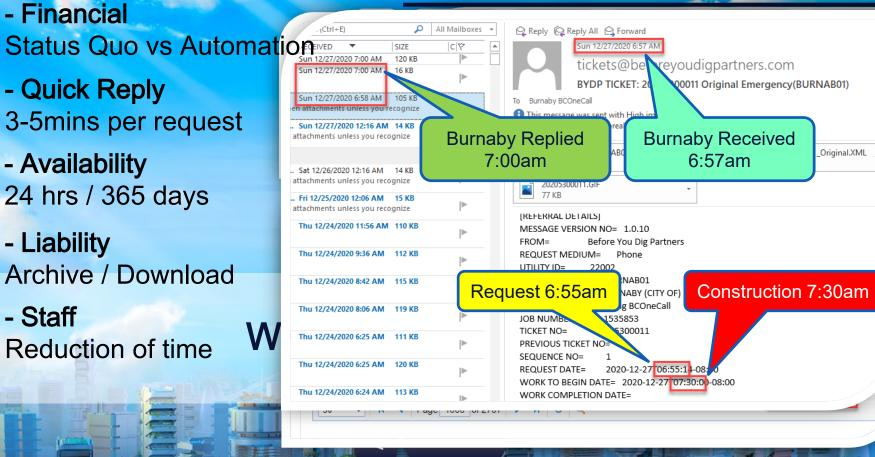
WHY and WHAT





2017 2018 2019 2020 2021

Original.XML



- Pictures! Lateral Service Lines

- Superman? Augmented Reality

Burnaby		Request by: ADHOC-T132536 Compiled on: 2018-JAN-31 for Address 7995 SUNCREST DR, BURNABY				
Service	Details					
WATER WS028906	Lot No: 21 Diameter: 19	RVICE Instal Permit No: MM Length: 55M E OF W PL	Permit Passe	d: Type: I	DOM	
STORM DS017507	Lot No: 21 Diameter: 15 PL Offset: 8.3	RVICE Instal Permit No: 474: 0MM Length 3M W OF E PL Riser at Main	28 Permit : 3.5M Ma PL Depth: 2	Passed: Y terial: PVC .1M	Type: Located	
SANITARY SS024134	Lot No: 21 Diameter: 10 PL Offset: 17 Riser at PL:	RVICE Instal Permit No: 474 0MM Length .07M N OF S PL Riser at Main PERMIT 02256 IS	27 Permit : 11.89M I PL Depth: :: Lateral	Passed: Y Material: I 1.52M Located: 23M	Type: _ocated c	
The City of Burr	naby does not	guarantee the a	ccuracy or cor	npleteness of	the inform	

 The City of Burnaby does not guarantee the accuracy or completeness of the inform responsibility for costs incurred as a result of errors, deficiencies, and/or onrissions from - It is the responsibility of the applicant to satisfy that the location and elevation of ser approval of a building permit. In issuing this information the City of Burnaby does r adeauate for future proceert development

1	Ste		
	sup8cos.W		
	7985 20		
	SS024133		

FUTURE ideas



SCAN ME

See what our customers get

Questions herman.louie@burnaby.ca